# Belmont Forum

# E-INFRASTRUCTURES & DATA MANAGEMENT Collaborative Research Action

climate change program on data integration, production, dissemination and adaptation service

Lee-Yaw Lin<sup>1</sup>, Jung-Lien Chu<sup>1</sup>, Shih-Yun Kuo<sup>1</sup>, Ginrong Liu<sup>2</sup>

<sup>1</sup>National Science and Technology Center for Disaster Reduction

<sup>2</sup>National Central University

**Scoping Workshop** 

November 28-29, 2016

ANR, Paris





# THE FRAMEWORK OF TAIWAN CLIMATE CHANGE RESEARCH PROGRAM(2017-2022)

Provide CC Science and Data service for Central, Local Govern. and Industry

Exchange Platform of CC Knowledge -Govn, Industry

Bridge S&T and Govern. Implementation

CC adaptation governance Suggestions

Taiwan CC Information & Knowedge Service Programme

#### **Climate Information Platform**

(Climate Scenario, Climate Coupling data, Climate, Hydrology, Ocean, Eco, Obs)

**Adaptation Knowledge Services** 

(Adaptation measure, Strategy Process, Crossdiscipline interaction, Tools,...)

Key Sector Vulnerability & Impact Research

(Water, Agricuture, Flood, Ecosys, Landslide, Landuse, Health, )

Climate Science & Simulation

Belmont Forum – EI&DM

S&T Tranfer & International Cooperation

Technology & Tools for CC Risk Assessment

Model of CC Adaptation



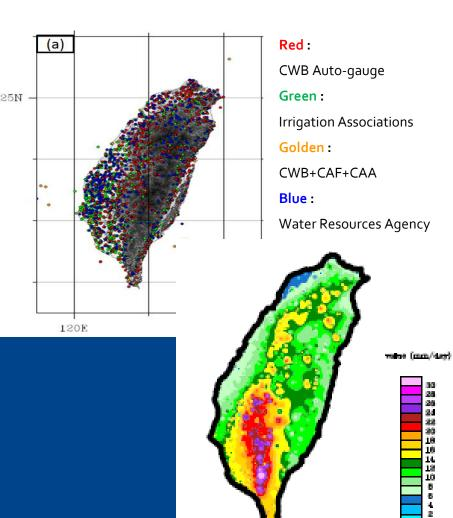




## TCCIP — Main results

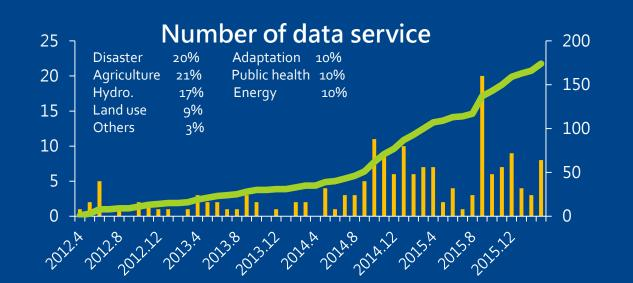
(Taiwan Climate Change projection and Information Platform)

- The first time to gather more than 1400 stations for long term rainfall record and to make it homogeneous and Gridded in Taiwan
- High Resolution (5Km x 5Km) projection data based on Statistical downscaling in Taiwan (IPCC AR5 45GCMs)
- Projection data of extreme event based on Dynamic downscaling in Taiwan (MRI + WRF)
- Module creation for connection between Meteorology and Hydrology study on Climate Change
- Impact assessment of property loss of flood under CC




# TCCIP — Main results (Cont.)

- Data service for domain scientists and government agencies
- Curriculum of IPCC AR5 for Governmental Agency, Academic Society, and General Public
- Science report on Taiwan Climate Change



#### Climate Change in Taiwan : Scientific Report 2011 (Summary)

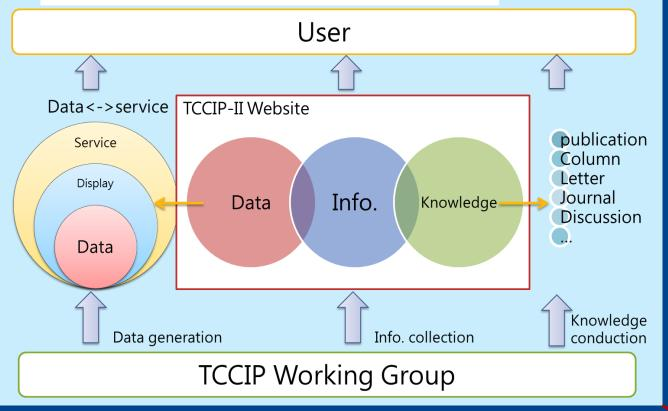


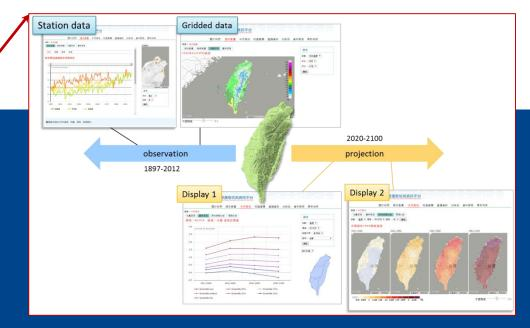
IPCC氣候變遷第五次評估報告 (第一工作小組) 導讀講座 IPCC CLIMATE CHANGE 2013: THE PHYSICAL SCIENCE BASIS

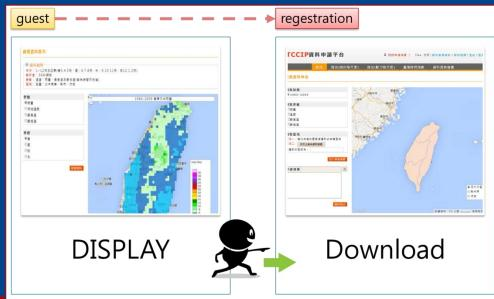


# A PLATFORM FOR DATA AND INFORMATION SERVICE

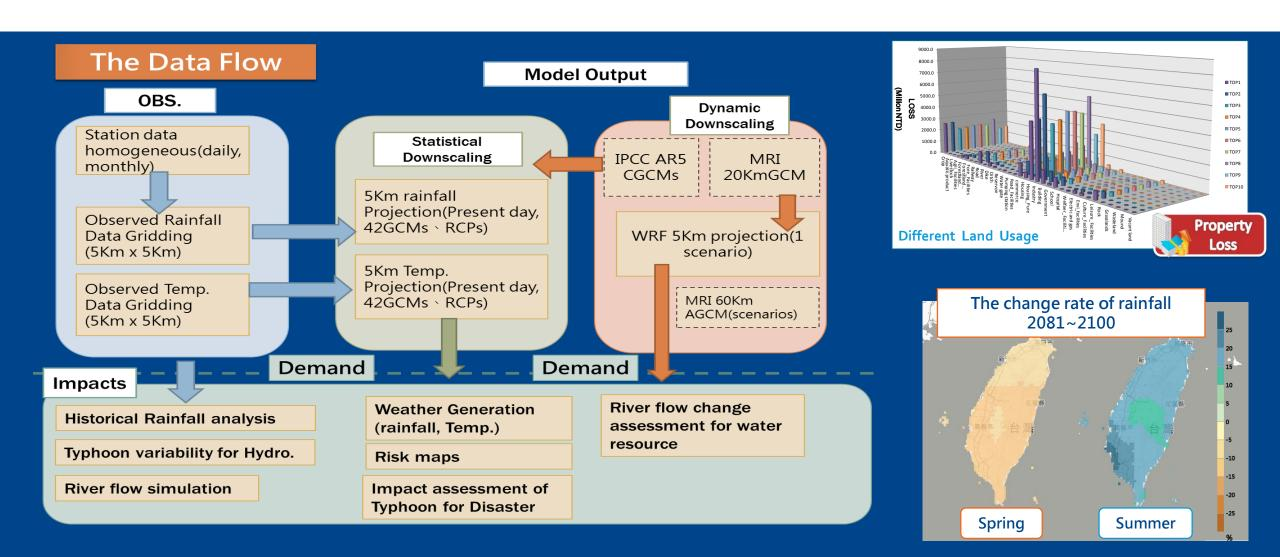
#### **Structure of TCCIP II Website**







### DATA MANAGEMENT

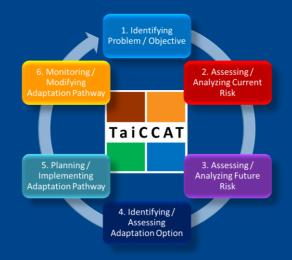


# TaiCCAT — Main results

(Taiwan integrated research program on Climate Change Adaptation Technology)

- Climate Adaptation 6-Steps is established to provide guidelines for different potential users.
  - Detail directives is prepared.
  - Check list is provided to evaluate the progress of adaptation plan
  - Assessment & Supporting Decision Tools have been developed
- Cross-sectoral system dynamics model is developed to identify the spillover effects or tradeoff among sectors.
  - Information flow through different sectors is analyzed.
  - Preliminary information protocol is proposed.
  - Apply cross-sectoral system dynamics model to identify key cross sectoral problems among key issues and adaptations
- Establish vulnerability and resilience indicator systems
- Establish user-friendly knowledge service platform





# TaiCCAT — Main results (Cont.)

1. Identifying Problem / Objective

2. Assessing / Analyzing Current Risk 3. Assessing /
Analyzing
Future Risk


4. Identifying / Assessing Adaptation Option 5. Planning / Implementing Adaptation Pathway 6. Monitoring / Modifying Adaptation Pathway

Monitorin

g plan

Revising

Plan



Water Resources

to Food Security

Impact on paddy production due to climate change and adaption measures of water resources

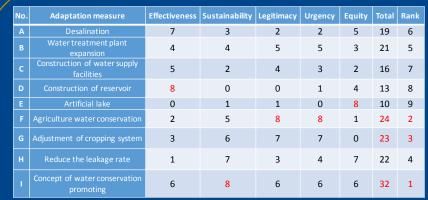




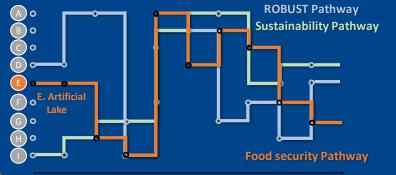


Public / Agriculture Water Risk





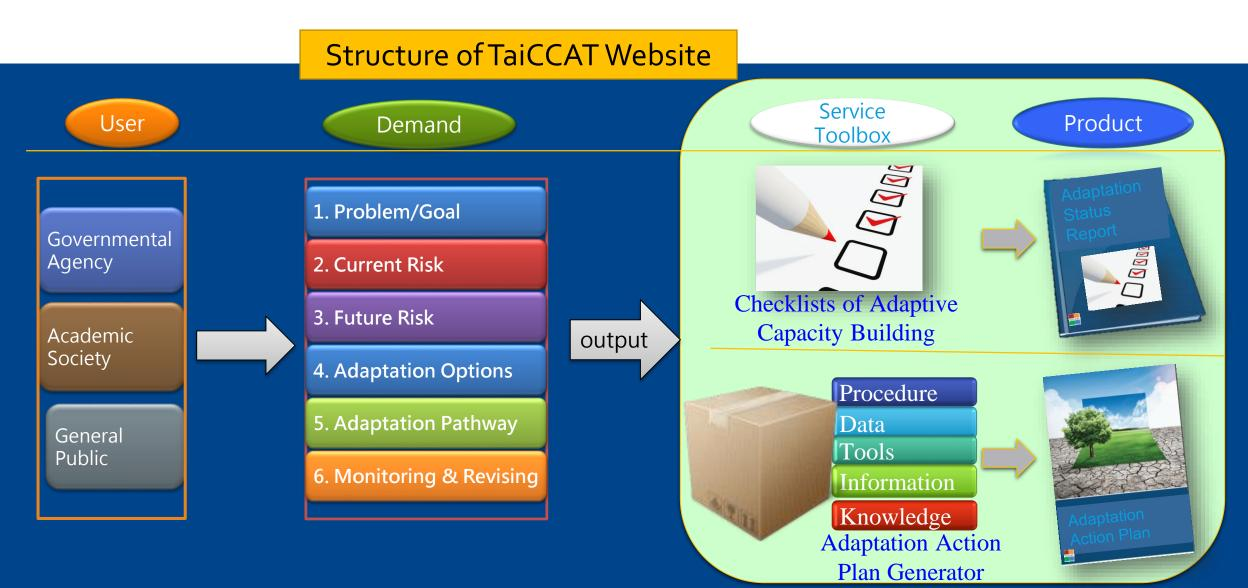
Identifying/Assessing Adaptation Options



outputs

**Adaptation Pathways** 

# SERVICE OF KNOWLEDGE PLATFORM



#### GAPS IDENTIFIED IN PREVIOUS STUDY PHASE

The Data format

For climatologists : NetCDF, Binary, ASCII....

For domain users: GIS-Based, shp file, csv......

The understanding of variables

For climatologists

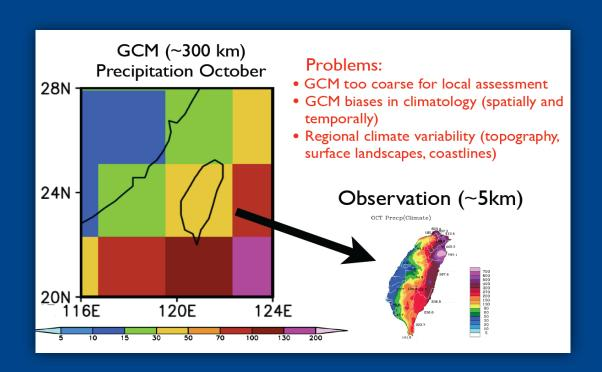
Temperature: Tave, Tmax, Tmin...

Rainfall: hourly, Daily, Monthly...

Wind: different levels, average wind, gust wind....

For domain users Temperature, Rainfall, Wind • The Time and Spatial resolution Extreme event: hourly rainfall is required

Public Health: meter-scale is required



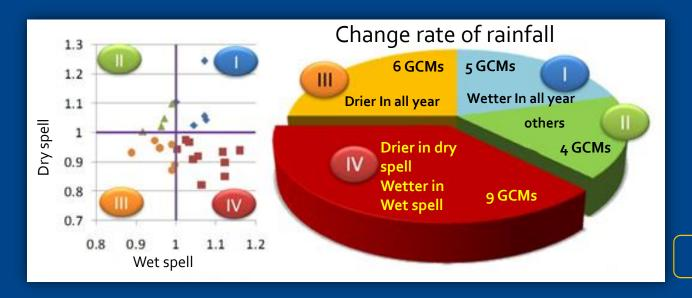
 $\Rightarrow$  Communication is required.

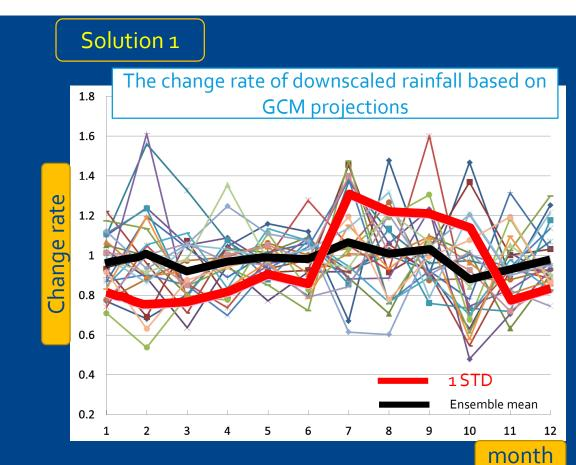
### GAPS IDENTIFIED IN PREVIOUS STUDY PHASE

The projection data application problem

For climatologists: the projection results based on multiple GCMs should all be considered

For domain users: Please give me just one answer

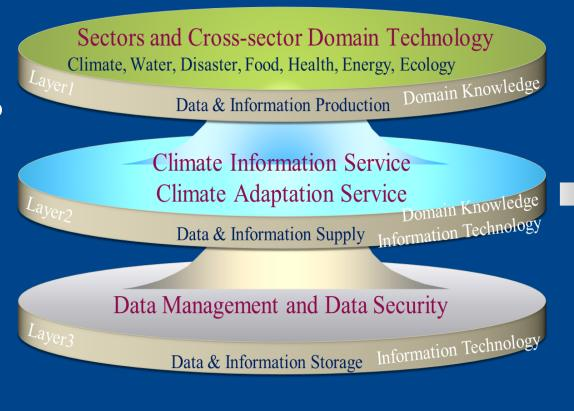




Solution 2

### FRAMEWORK OF E-I&DM IN TAIWAN

- Bridge the gap between the government, general public and science on climate change issues
- Provide user-demand projection data to users between sectors
- Conduct a user-friendly platform for Data and Information service on CC
- Summary for policy makers on impacts assessment and adaptation under CC
- Facilitate the data workflows among domain scientists, HPC, and data scientists



Client:

Industry

• Governmental Agencies

**Professionals** 

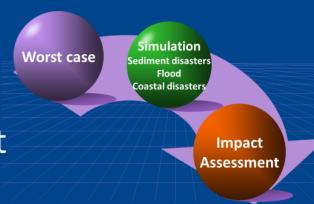
General Public

• Academic Society

## **EXPECTATIONS FROM E-I&DM CALL**

- Data and information protocols to facilitate international collaboration
- Data modelling for interdisciplinary decision making
- User/data-provider oriented strategies on E-I&DM
- Interdisciplinary collaboration on riskassessment/decision-making of global changes
- Best practices on E-I&DM involved in studies of disaster reduction, water resources, and climate change
- Resolutions of uncertainties affecting data management





# Thank You